



Marker "A"

Marker "B"

Woodrock



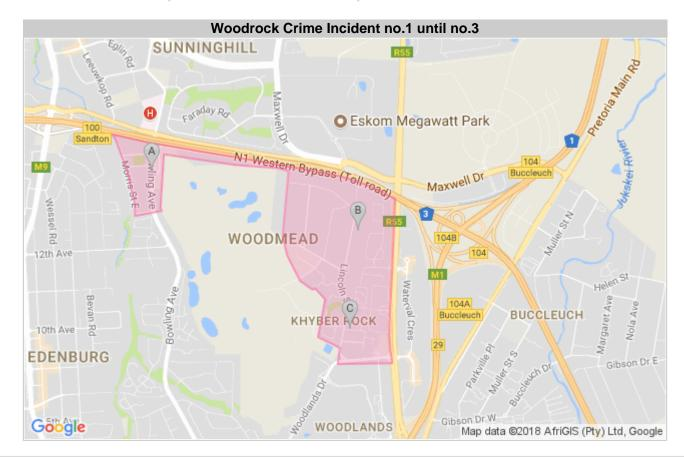
Hijacking



Robbery - Residential



Arrest





Group: Contact-Related Crimes

Group Type: Hijacking Area: Woodrock Latitude: -26.0423886

Longitude: 28.069683899999973

Address: Cnr riley Street & Bowling Avenue, Khyber Rock,

Johannesburg

Incident date / Time: 2017-12-22 12:05

SAPS Case No: N/A SAPS Rep. Officer: N/A

Notes

B75 reported a Savuka Security Technical vehicle was reported hijacked at the Corner end of Riley Street and Bowling Avenue. It was reported that Savuka response team responded and the suspect left the vehicle at next to Pine Wood Office Park and they jumped the freeway on foot. People who were driving the vehicle were Mthokozisi and Riaan. No injuries were reported and no case was opened.



Group: Non-contact Crimes Group Type: Arrest Area: Woodrock

Latitude: -26.0468699 Longitude: 28.087369999999964 Address: 42A Lincoln Street, Khyber Rock

Incident date / Time: 2017-12-01 10:25 SAPS Case No: Pending

SAPS Rep. Officer: Constable Godfrey and Constable Mapela

Notes

A domestic worker Precious was arrested for stealing jewellery at No.42A Lincoln Street. According to B75 the client Mrs Ingrid Nicolaus complained about her domestic worker Precious accusing her of stealing her jewellery. SAPS informed, Constable Godfrey and Constable Mapela arrived on scene driving a marked Nissan Hardbody registration number BTS 411 B and a case of theft was opened.

Suspects

Name: Preecious Surname: Unknown Race: Black

Suspect Notes: None

Eve Color: Brown Hair Color: Black

Armed with: Unknown Arrested: Yes

Build: Average

Goods Taken

Description: Jewellery Value: Unknown

Marker "C

Woodrock Crime Incident #3 KHYBER R The Country Club Woodmead Retail Park © Googlehannesburg... Map data @2018 AfriGIS (Pty) Ltd, Google

Group: Contact-Related Crimes Group Type: Robbery - Residential

Area: Woodrock Latitude: -26.05446

Longitude: 28.08663200000001

Address: Unit 4 and Unit 3 Tibet Close, Althea Avenue, Khyber Rock

Incident date / Time: 2017-12-01 09:45

SAPS Case No: Pending

SAPS Rep. Officer: Constable Godfrey And Constable Mabena

Armed with: Shotgun

Armed with: Pistol

Arrested: No

Arrested: No

Arrested: No

Notes

A house robbery was reported at Unit 4 and Unit 3 Tibet Close, Althea Avenue. According to B06 and B75 five African male suspects armed with firearms their faces covered with musk, it was not clear whether a remote control was used or a gate was derailed, but the gate was tested the presence of the client and can be easily be derailed. The suspects proceeded to Unit 4 where they forced a pedestrian gate opened and broke the lock, inside the house they got the client, they tied him with shoe laces. 1x firearm extra 32 specials, 1x Lenovo, 1x gate remote and R20 cash were reported stolen. At Unit 3 the suspects took 1x gate remote control and jewellery. SAPS informed, Constable Godfrey And Constable Mabena attended the scene driving a marked SAPS vehicle registration number BJS 411 B for further investigation.

Suspects

Name: Unknown Surname: Unknown Race: Black

Suspect Notes: None

Name: Unknown Surname: Unknown Race: Black

Suspect Notes: None Name: Unknown

Surname: Unknown Race: Black

Suspect Notes: None Name: Unknown Surname: Unknown

Race: Black Suspect Notes: None

Name: Unknown Surname: Unknown

Race: Black Suspect Notes: None Eye Color: Brown Hair Color: Black

Build: Average

Eve Color: Brown Hair Color: Black Build: Average

Eye Color: Brown Hair Color: Black

Build: Average

Eye Color: Brown Hair Color: Black Build: Average

Armed with: Shotgun

Armed with: Shotgun

Arrested: No

Arrested: No

Armed with: Pistol

Eye Color: Brown Hair Color: Black Build: Muscular

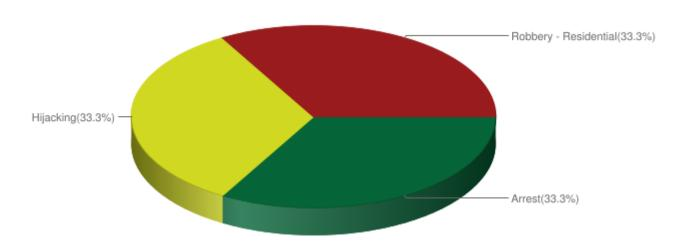
Goods Taken

Description: 1x firearm extra 32 specials, 1x Lenovo, 1x gate remote Value: Unknown

and R20 cash

Crime Summary:

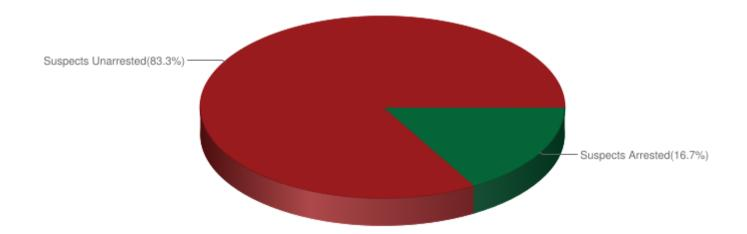
Crime Incidents by Percentage



Crime Incidents Trend Chart - December 2017



Amount of Suspects Arrested







Marker "A"

Marker "B"

Woodrock



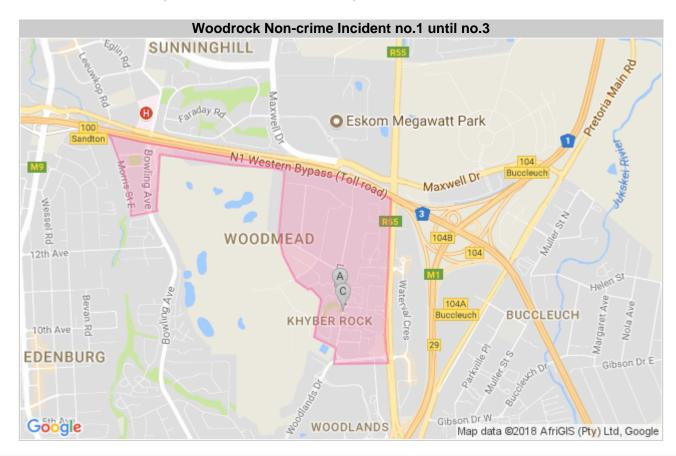
Suspicious Vehicle



Suspicious Person



Injured / Sick Person





Group: Person

Group Type: Injured / Sick Person

Area: Woodrock

Address: Lincoln Lane, Khyber Rock Village, Khyber Rock

Incident date / Time: 2017-12-19 07:10

Latitude: -26.051948

Longitude: 28.08608509999999

Notes

A sick old lady was reported running naked with underwear only at Lincoln Lane, Khyber Rock Village. B75 dispatched, upon arrival they confirmed an old lady collapsed. 911 Netcare informed and they arrived the lady was taken to hospital.



Group: Suspicious

Group Type: Suspicious Person

Area: Woodrock

Address: Lincon Street, Khyber Rock Village Incident date / Time: 2017-12-09 07:10

Latitude: -26.051948

Longitude: 28.08608509999999

Notes

A suspicious man was reported sitting on the pavement at Lincoln Street, Khyber Rock Village. B75 went to investigate, upon arrival he found the man Jeffrey who reported that he was going to work at Unit 1 Khyber Rock Village and as well Mrs Sue confirmed knowing Jeffrey as her employee.

Woodrock Non-crime #3 Marker "C"



Group: Suspicious
Group Type: Suspicious Vehicle
Area: Woodrock
Address: Khyber Rock Village, Lincoln Street
Incident date / Time: 2017-12-08 09:05
Latitude: -26.05319

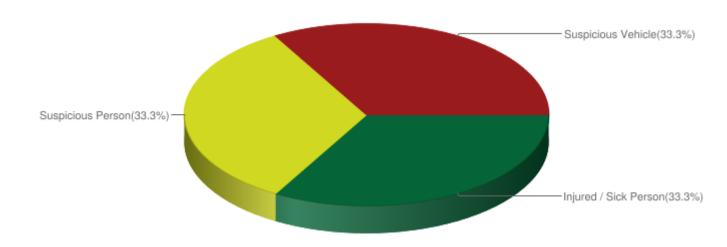
Longitude: 28.086352900000065

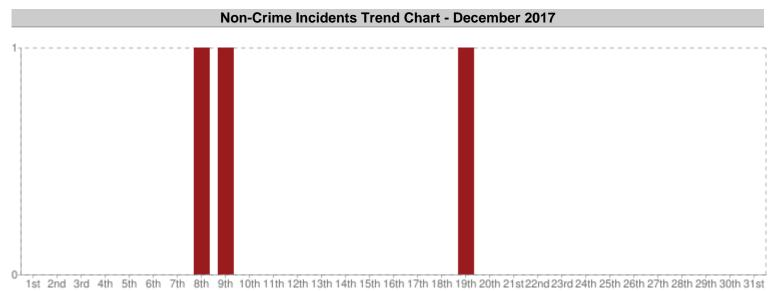
Notes

A suspicious white bakkie registration number not given was reported parked at the main gate of the Khyber Rock Village. B75 went to investigate, on his arrival he spoke to the driver of the bakkie and the client arrived and confirmed that he was going to work at Unit 16 Khyber

Non-crime Summary:

Non-crime Incidents by Percentage









Woodrock



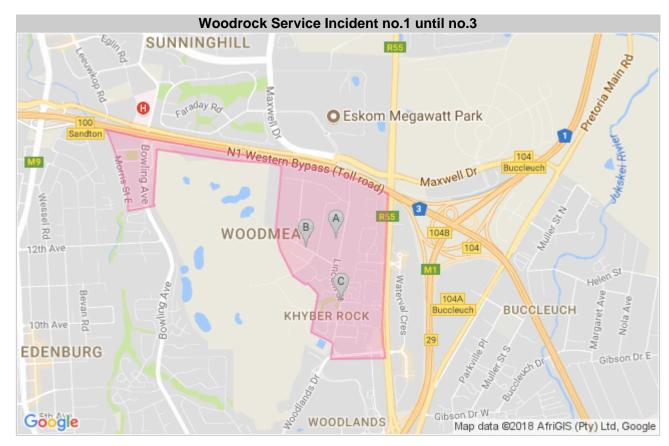
Street Lights: Out of Order

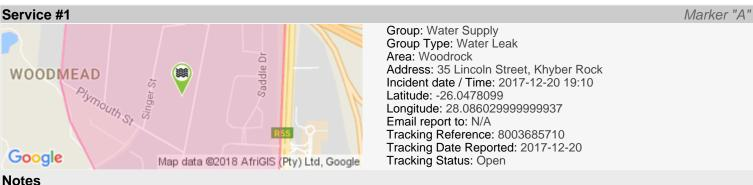


Water Leak

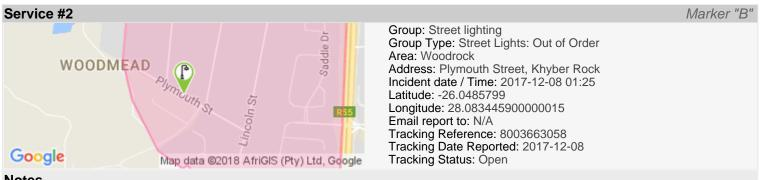


Potholes





A water leakage was reported at No.35 Lincoln Street. JHB Water informed, reference number 8003685710 obtained.



Notes

Streetlight poles No.18;20;22;25;27;31 and 35 were reported out of order at Plymouth Street. City Power informed, reference number 8003663058 obtained.

Service #3 ROCK

Wate Cres

ROCK

Map data ©2018 AfriGIS (Pty) Ltd, Google KHYBER ROCK

Marker "C"

Group: Roads and Pavements

Group: Roads and Pavements
Group Type: Potholes
Area: Woodrock
Address: Corner Barbet Close and Lincoln Street
Incident date / Time: 2017-12-06 06:30
Latitude: -26.0527099
Longitude: 28.08648100000005
Email report to: N/A
Tracking Reference: 8003658649
Tracking Date Reported: 2017-12-06
Tracking Status: Open

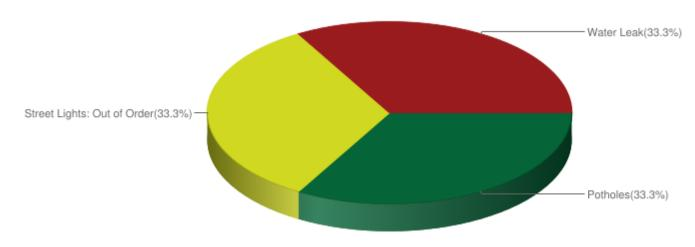
Notes

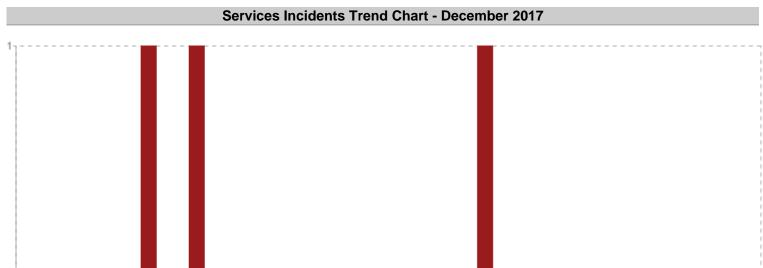
Google

A dangerous pothole was reported at Corner Barbet Close and Lincoln Street. JRA informed, reference number 8003658649 obtained.

Services Summary:

Service Incidents by Percentage





1st 2nd 3rd 4th 5th 6th 7th 8th 9th 10th 11th 12th 13th 14th 15th 16th 17th 18th 19th 20th 21st 22nd 23rd 24th 25th 26th 27th 28th 29th 30th 31st





Woodrock

No Service Provision incidents have been recorded in Woodrock

Service Provision Summary:

| | Service Provision Incidents by Percentage |
|----|--|
| | |
| | Service Provision Incidents Trend Chart - December 2017 |
| _ | |
| 1- |] |
| | |
| | |
| | |
| | |
| | |
| | |
| | |
| | |
| | |
| | |
| | |
| n. | |
| v. | 1et 2nd 3rd 4th 5th 6th 7th 8th 9th 10th 11th 12th 13th 14th 15th 16th 17th 18th 10th 20th 20th 21et 22nd 23rd 24th 25th 26th 27th 28th 29th 30th 30th 30th 20th 20th 20th 20th 20th 20th 20th 2 |